HUSSAR, Alberta





N R E

ECONOMIC CAPACITY PROFILE

Population (2001): 181 Unemployment (2001): 0.0%

Settlement pattern: Concentrated

The New Rural Economy2 Project looked at the vitality of 20 rural sites across Canada. We used four variables and twenty indicators to assess local capacities to support economic development. The graphs on this page show the results for Hussar.

The chart to the left shows an overall ranking of the 20 NRE rural sites. The charts below show different views of the same data. Use the colour scheme (or shading) to compare charts.

Hussar, All Indicators

Site Ranking, Economic Capacity (Average Score) 4.0 3.5 HUSSAR

VARIABLES and INDICATORS

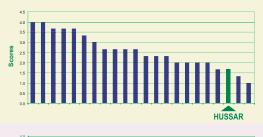
ENTREPRENEURSHIP

Level of self-employment

Access to micro-financing

Level of non-primary employment

Site Ranking By Variable



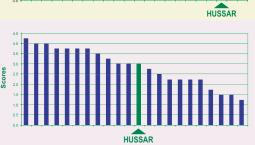
HUMAN RESOURCES

ED Education level

LM Labour market (employment level)

CL Proximity to College

Proximity to University



INFRASTRUCTURE

TR Access to transportation

Availability of public services

CO Level of communications

Access to public buildings

Proximity to high school

WS Water/sewage service levels

HW Proximity to major highway

BUSINESS ENVIRONMENT

Access to industrial park

SH Level of commercial shopping

Access to financial institutions


EC Access to economic dev't agencies

UR Proximity to urban centre

Concentration of retail activity







ENTREPRENEURSHIP HUMAN RESOURCES UR CL UN ΙP HW PS CO HS PB ANTOURT SARTHI Hussar, Average Score by Variable JUSINESS ENVIRONMENT

JALL STRUCTURE