Assessing the Sustainability of Restoring Wetlands: the Case of the Bay of Fundy

Michelle Anderson

Department of Geography, Planning, and Environment, Concordia University, Montreal, Quebec



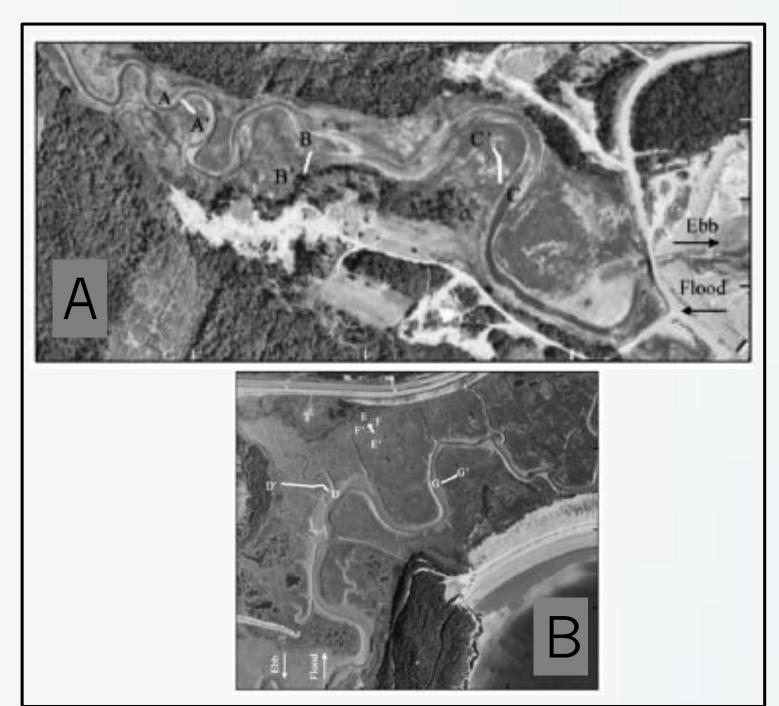
Introduction

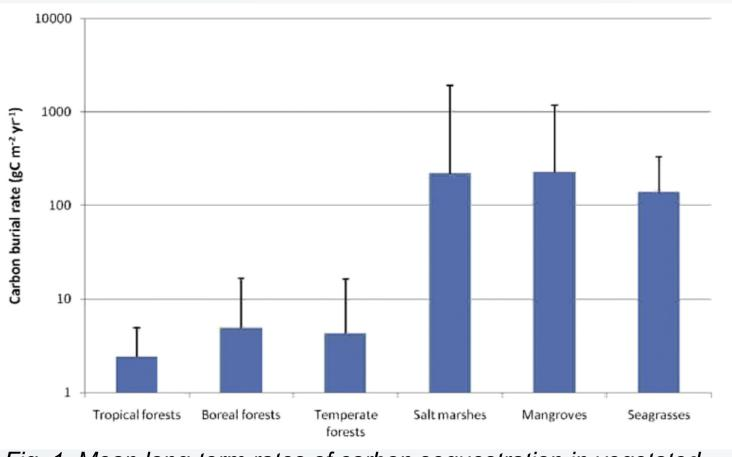
- Rising sea levels threaten to inundate coastal lands¹
- Policymakers are increasingly considering the sustainability of removing flood mitigation measures, such as sea walls and dykes²
 Advantages of restoring coastal wetlands:

 Act as natural flood barriers²
 Self-adaptive³
 High annual rates of carbon sequestration^{4,6} (Fig.1)

Discussion

 Assessing the overall sustainability of restoring wetlands in the Bay of Fundy proves to be a difficult task
 Numerous complexities in quantifying the net-benefits versus consequences of removing dykes for wetland conversions exist:








Fig. 1. Mean long-term rates of carbon sequestration in vegetated coastal ecosystems (Chmura, 2013).

Fig. 2. A dyke overlooking the Cumberland Basin (Craig Norris, fundy-biosphere.ca).

- 85% of salt marshes have been lost in the Bay of Fundy due to dyking by Acadian Settlers over 350 years ago⁵
- The Bay of Fundy's dykelands provide an interesting case study in evaluating the sustainability of restoring wetlands (Fig. 2)

Review of the Literature

- Difficulty including all ecosystem services, and various factors in the same study
- Coastal wetlands in the region vary greatly, and are unique in terms of ecological composition, making paired comparisons difficult¹¹ (Fig. 6)

Fig. 6. Photographs of a pair of marshes adapted from Byers & Chmura's (2014) study, located in the outer and upper Bay of Fundy. (A) Dipper Harbour marsh, a natural reference study site; (B) Saint's Rest marsh, a recovering marsh study site. The photographs demonstrate the variations between each marsh, which impeded a quantitative analysis.

- A targeted approach to research and restoration is highly suggested throughout the literature
 - Cumberland Basin
 - Largest tides in the world¹⁷
 - Ideal conditions for high rates of sedimentation to occur¹² (Fig. 7)
- Suggested that future cost evaluations will need to consider:
- Cultural values of dykelands¹⁴
- The literature emphasizes that accurate assessments in the region are dependent on topographic data, such as GIS and LiDAR^{6,7} (Fig. 3)
- Researchers studied various factors and functions of numerous coastal wetlands in the Bay of Fundy region, with varied results in terms of successful restoration:

Carbon	 Higher rates of carbon accumulation and density⁸ (Fig. 4 & 5) Burial rates five times the average of a nearby natural marsh⁹ No net-benefit in restoring wetlands in Nova Scotia altogether, however certain wetlands should be targeted for their high rates of carbon sequestration¹⁰ 	
Hydrology	 Subsurface hydrology of restored marshes can possibly be restored in half a century¹¹ Water nutrients of impounded conversions do not reach levels high enough to support diverse wildlife¹² Moisture variability in stratigraphic records provide evidence that recovered wetlands create critical habitats for endangered species such as the Blanding's turtle¹³ 	
Cost	 Salt marsh restoration is a cost effective solution for creating natural barriers to combat rising sea levels³ Survey results show that respondents felt appropriate flood mitigation measures should be considered before cost, and 	

- Cost of private land acquisitions⁹
- Despite recommendations, LiDAR data appears to be absent in recent literature (Fig. 8)

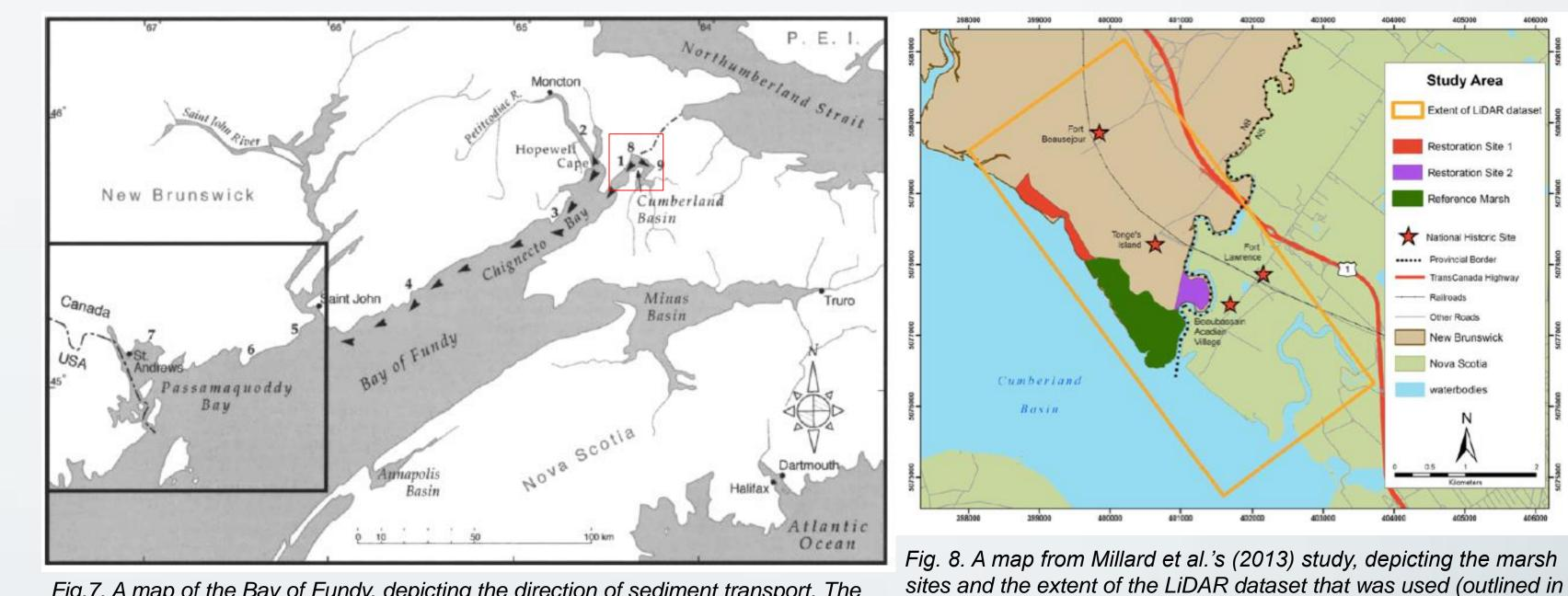


Fig.7. A map of the Bay of Fundy, depicting the direction of sediment transport. The Cumberland Basin is outlined in red, where wetland restoration research is concentrated (Adapted from Connor et al. 2001).

Recommendations for future research in the Bay of Fundy:

- Include numerous ecological services
- Consider variations between wetlands
- Continue to target research and restoration efforts in the Cumberland Basin
- Consider the cultural value of dykelands and private land acquisition costs

yellow), located on the coastline of the Cumberland basin.

• Build and utilize LiDAR datasets

- prefer dykelands to wetlands for their cultural value¹⁴
- High probability of successful restoration based on recovery of plant species such a the Spartina alterniflora¹⁵
- Classification of vegetation in relation to ecological functions provides a foundation of quantitative data for future modeling of each wetland in the region, to better guide sustainable restoration decisions¹⁶

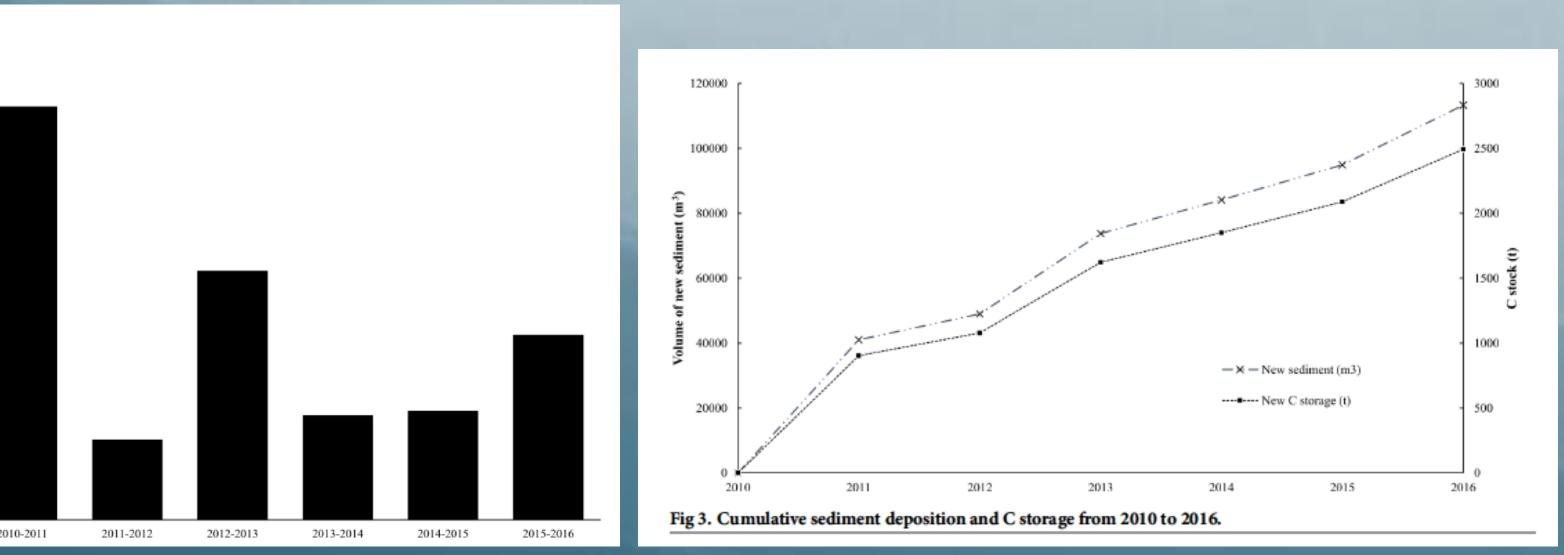


Fig. 4. Mean annual C accumulation rates in a recovering marsh from 2010-2016 (Wollenberg et al., 2018).

Vegetation

Fig. 5. Cumulative sediment deposition and C storage of a restored marsh from 2010-2016 (Wollenberg et al., 2018).

References

- 1. Stocker, T. F., Qin, D., Plattner, G. K., Tignor, M., Allen, S. K., Boschung, J., Nauels, A., Xia, Y., Bex V., & Midgley, P. M. (2013). Climate change 2013: The physical science basis. *Contribution of working group I to the fifth assessment report of the intergovernmental panel on climate change*, 1535.
- . Roman, C. T. (2012). *Tidal marsh restoration: a synthesis of science and management*. Island Press.
- Singh, K., Walters, B. B., & Ollerhead, J. (2007). Climate change, sea-level rise and the case for salt marsh restoration in the Bay of Fundy, Canada. *Environments*, 35(2), 71.
- 4. Mcleod, E., Chmura, G. L., Bouillon, S., Salm, R., Björk, M., Duarte, C. M., Lovelock, C. E., Schlesinger, W. H., & Silliman, B. R. (2011). A blueprint for blue carbon: toward an improved understanding of the role of vegetated coastal habitats in sequestering CO2. *Frontiers in Ecology and the Environment*, *9*(10), 552-560.
- 5. Singh, K., Walters, B. B., & Ollerhead, J. (2007). Climate change, sea-level rise and the case for salt marsh restoration in the Bay of Fundy, Canada. *Environments*, 35(2), 71.
- 6. Chmura, G. L. (2013). What do we need to assess the sustainability of the tidal salt marsh carbon sink?. Ocean & Coastal Management, 83, 25-31.
- 7. Millard, K., Redden, A. M., Webster, T., & Stewart, H. (2013). Use of GIS and high resolution LiDAR in salt marsh restoration site suitability assessments in the upper Bay of Fundy, Canada. *Wetlands ecology and management*, 21(4), 243-262.
- 8. Connor, R. F., Chmura, G. L., & Beecher, C. B. (2001). Carbon accumulation in Bay of Fundy salt marshes: implications for restoration of reclaimed marshes. *Global Biogeochemical Cycles*, *15*(4), 943-954.
- 9. Wollenberg, J. T., Ollerhead, J., & Chmura, G. L. (2018). Rapid carbon accumulation following managed realignment on the Bay of Fundy. PloS one, 13(3).
- 10. Gallant, K., Withey, P., Risk, D., van Kooten, G. C., & Spafford, L. (2020). Measurement and economic valuation of carbon sequestration in Nova Scotian wetlands. *Ecological Economics*, 171, 106619.
- 11. Byers, S. E., & Chmura, G. L. (2014). Observations on shallow subsurface hydrology at Bay of Fundy macrotidal salt marshes. *Journal of Coastal Research*, *30*(5), 1006-1016.
- 12. Loder, A. L., Spooner, I. S., McLellan, N. R., Kurek, J., & Mallory, M. L. (2019). Water Chemistry of Managed Freshwater Wetlands on Marine-Derived Soils in Coastal Bay of Fundy, Canada. Wetlands, 39(3), 521-532.
- 13. Spooner, I., Principato, S., Hill, N., White, H., Dunnington, D., Neily, T., & Stolze, S. (2017). Late Holocene records of changing moisture regime from wetlands in southwestern Nova Scotia, Canada: implications for wetland conservation and restoration. *Northeastern Naturalist*, *24*(3), 331-348.
- 14. Sherren, K., Loik, L., & Debner, J. A. (2016). Climate adaptation in 'new world'cultural landscapes: The case of Bay of Fundy agricultural dykelands (Nova Scotia, Canada). Land use policy, 51, 267-280.
- 15. Byers, S. E., & Chmura, G. L. (2007). Salt marsh vegetation recovery on the Bay of Fundy. *Estuaries and Coasts*, 869-877.
- 16. Porter, C., Lundholm, J., Bowron, T., Lemieux, B., van Proosdij, D., Neatt, N., & Graham, J. (2015). Classification and environmental correlates of tidal wetland vegetation in Nova Scotia, Canada. *Botany*, *93*(12), 825-841.
- 17. Scott, D. B., Frail-Gauthier, J., & Mudie, P. J. (2014). Coastal wetlands of the world: geology, ecology, distribution and applications. Cambridge University Press.